Virtual Water Values (ViWA)

(in

GROW – Collaborative Project ViWA: Multiscale Monitoring of Global Water Resources and Options for their Efficient and Sustainable Use

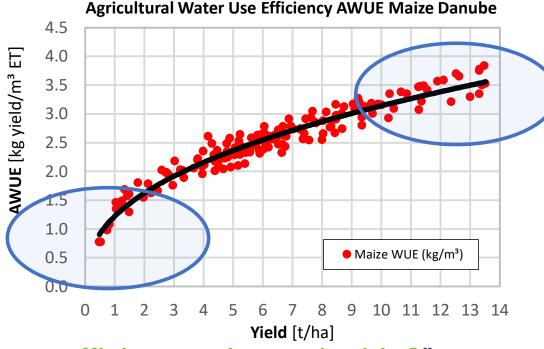
viwa.geographie-muenchen.de/viwa-marketplace/ Side-Event on Friday, Oct 23, 10:00 a.m.

5. 3

ViWA – science issues

- Agriculture uses 92 % of all green and blue water (rainwater, irrigation). Waterinefficient, wasteful agriculture withholds water from natural ecosytems and human use without any gain for both. Monitoring and improving agricultural water use efficiency (AWUE) contributes to SDGs 2 and 6.
- Sustainable development postulates that natural resources, like water, be used with the highest possible sustainable efficiency; globally – regionally – locally.
- The ViWA question consequently is not
 - "how much virtual water is used by agriculture?"

but



Virtual Water Values

- "how can water use in agriculture become more efficient and sustainable?"





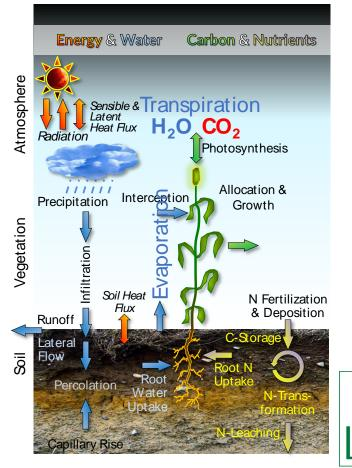
ViWA – Three Research Goals

ViWA aims at improving practical understanding of efficiency and sustainability in agricultural water use. On the global, regional and local scale!

1. How can AWUE be monitored globally and regionally using big environmental data that informs water-food-energy simulations?



Global Agricultural Water Use Efficiency (AWUE) Monitor



Crop growth simulations informed by satellite observations determine actual AWUE and yields.

Big Environmental Data: 15000 Sentinel-2 images have been analysed.

High Performance Environmental Computing: global simulations with 1km/1h resolution

> see images: <u>vista-geo-</u> service.de/ViWA_Testsites/



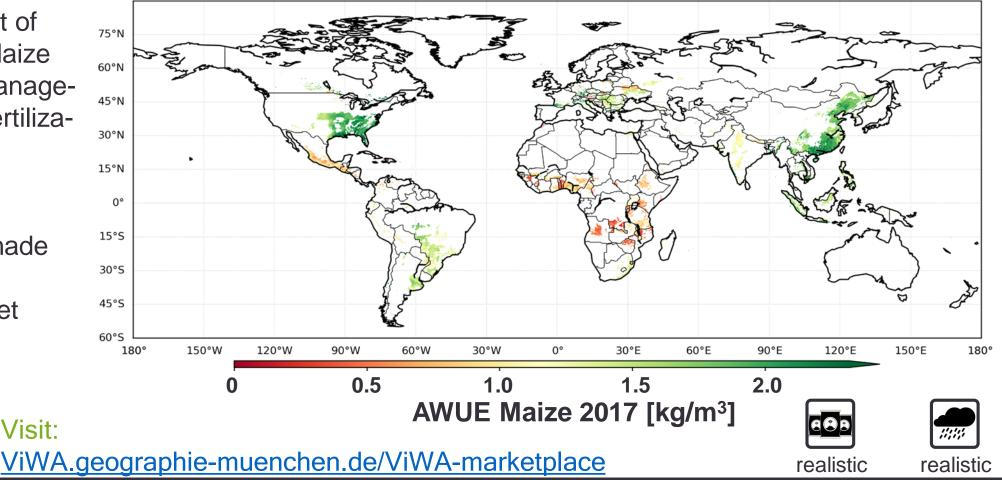


Global Agricultural Water Use Efficiency (AWUE) Monitor

Map shows a result of global AWUE for Maize 2017 under real management conditions (fertilization, irrigation).

All results will be made available through foodsecurtity-tep.net

MU



ViWA – Virtual Water Values | GROW Final Conference Berlin| Oct. 21, 2020 | Slide 4 of 16





ViWA – Three Research Goals

ViWA aims at improving practical understanding of efficiency and sustainability in agricultural water use. On the global, regional and local scale!

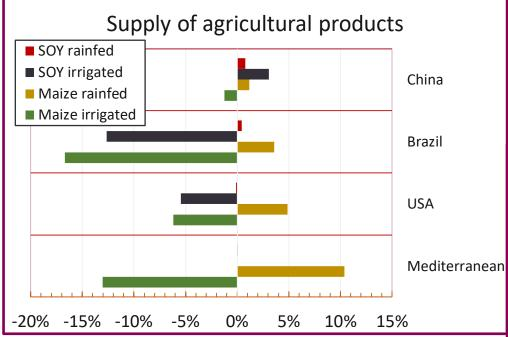
- 1. How can AWUE be monitored globally and regionally using big environmental data that informs water-food-energy simulations?
- 2. How can improvements in AWUE best be incentivised through its consideration in ecological and economic analyses of water use and food trade scenarios?



Virtual Water Values

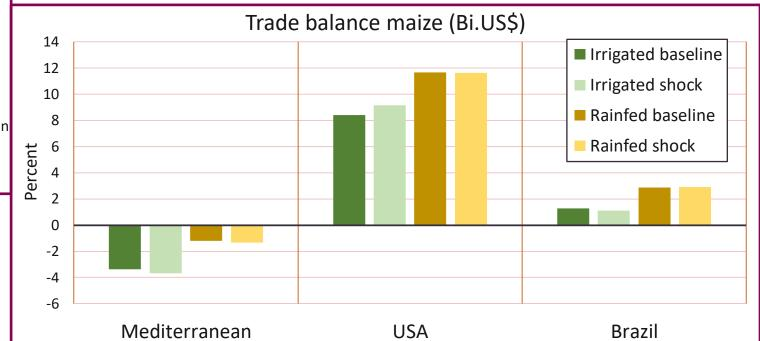
ViWA – Highlights

CGE-Simulations of Policy Impacts: Pricing of Irrigation Water



Simulation based on the ART-model of the Kiel Institute for the World Economy

KIEL INSTITUTE FOR THE WORLD ECONOMY Scenario: Introduction of water pricing for irrigation globally on all agricultural land and crops







ViWA – Three Research Goals

ViWA aims at improving practical understanding of efficiency and sustainability in agricultural water use. On the global, regional and local scale!

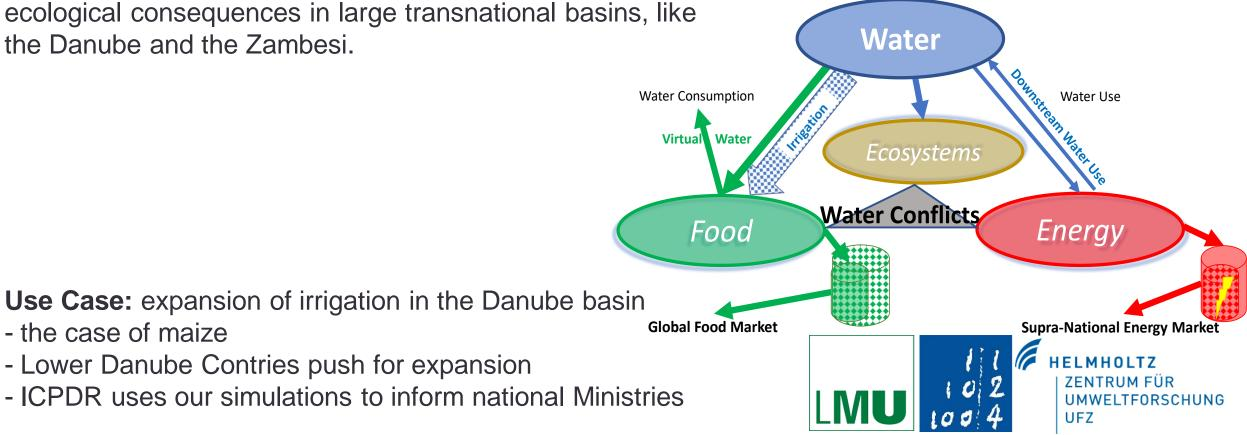
- 1. How can AWUE be monitored globally and regionally using big environmental data that informs water-food-energy simulations?
- 2. How can improvements in AWUE best be incentivised through its consideration in ecological and economic analyses of water use and food trade scenarios?
- 3. How can regional water-food-energy conflicts be analysed and negative ecological impacts be assessed?






Regional Water-Food-Energy-Ecosystems Assessment

ViWA analyses water-food-energy conflicts and their ecological consequences in large transnational basins, like the Danube and the Zambesi.



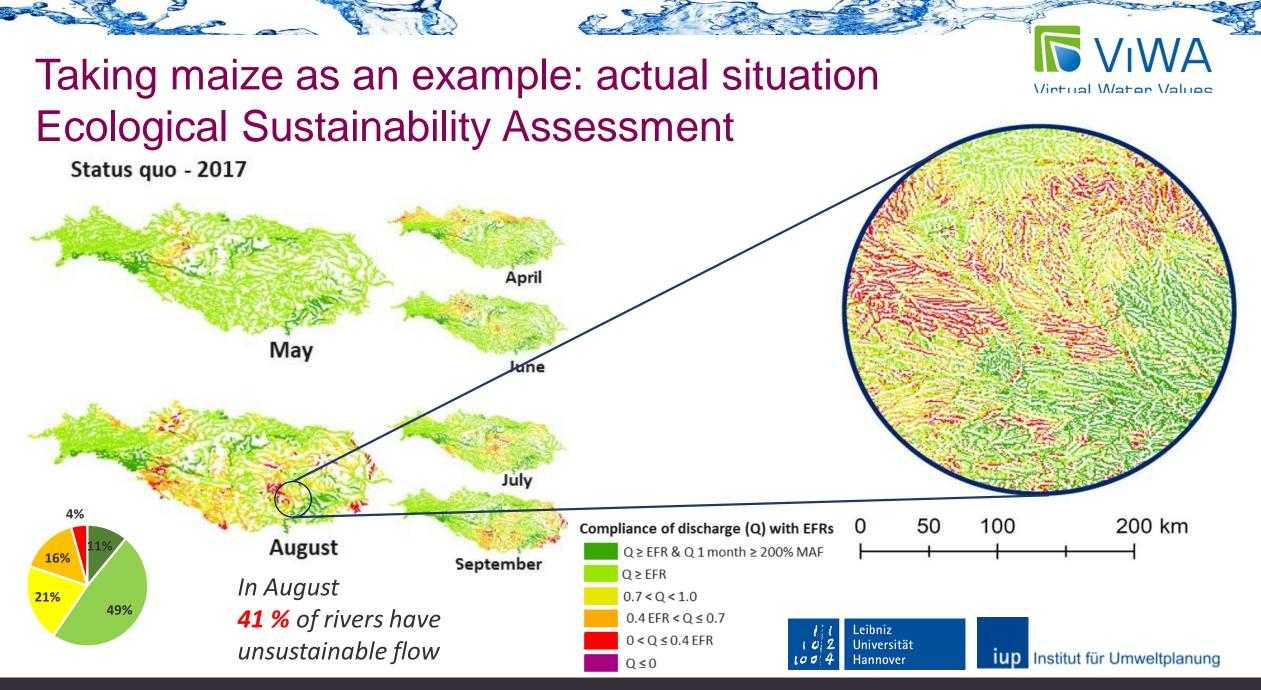
Rainfall



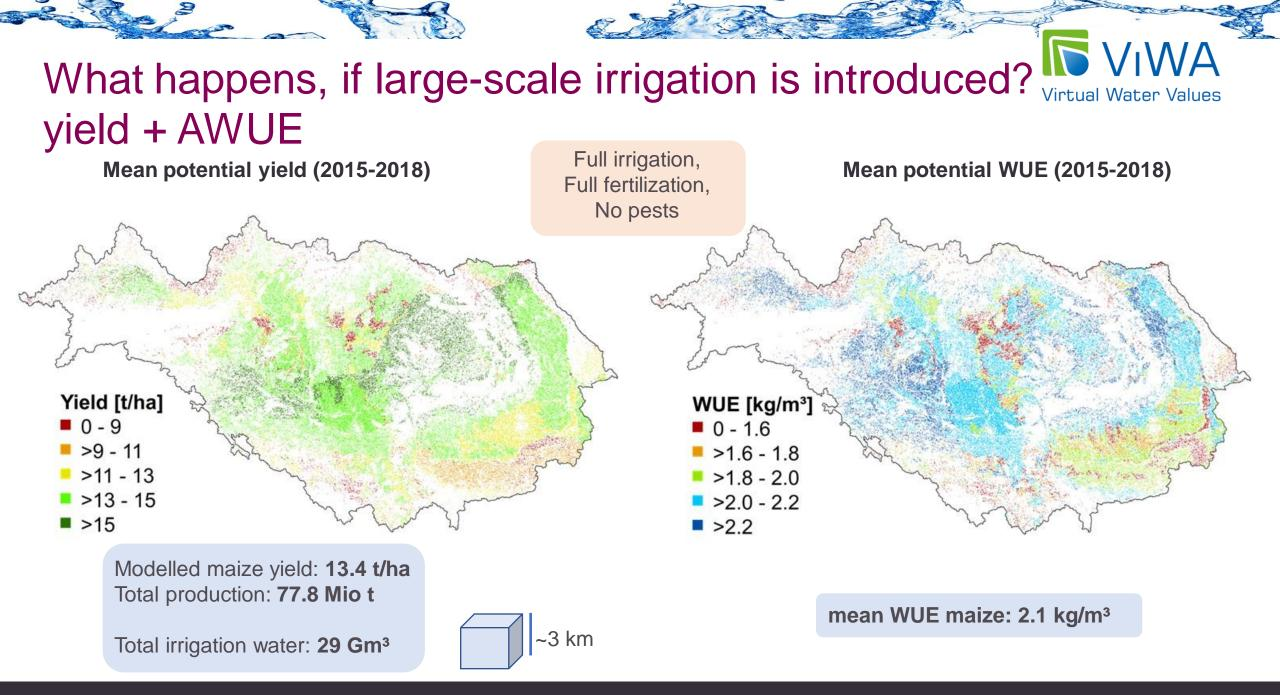
Modelled maize yield: **6.9 t/ha** EUROSTAT (Danube countries): **6.8 t/ha**

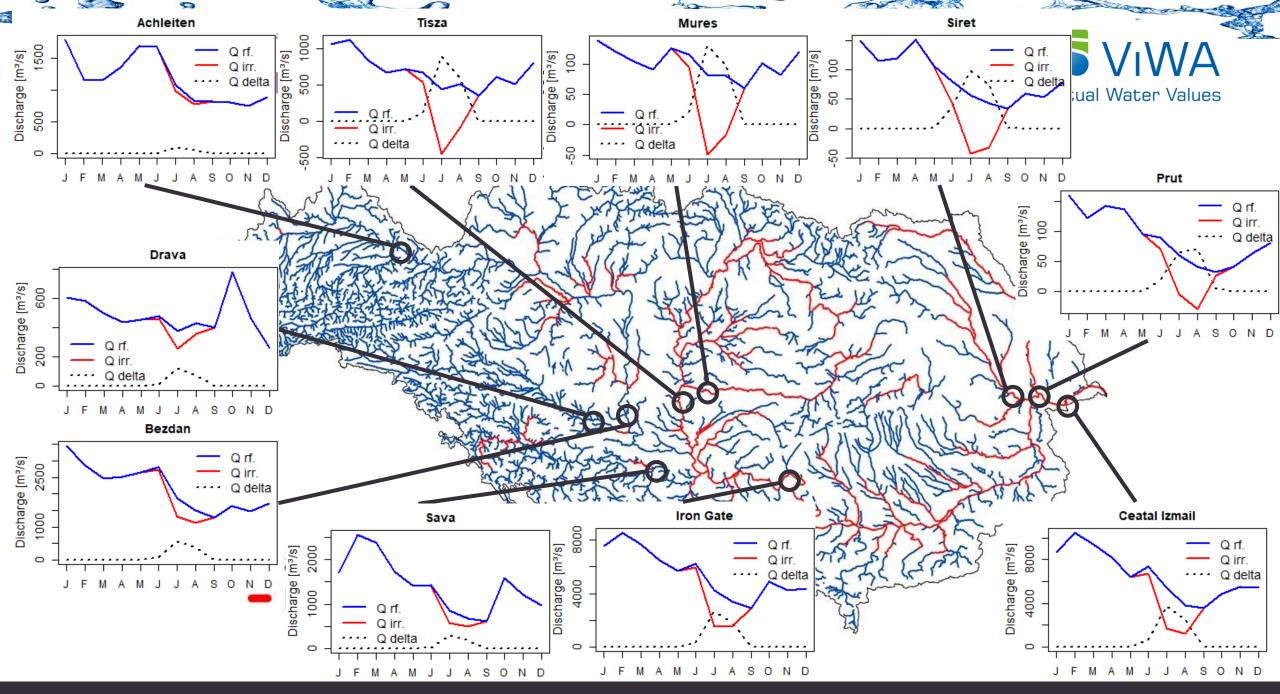
Total production: **40.2 Mio t**

mean WUE maize : 1.8 kg/m³

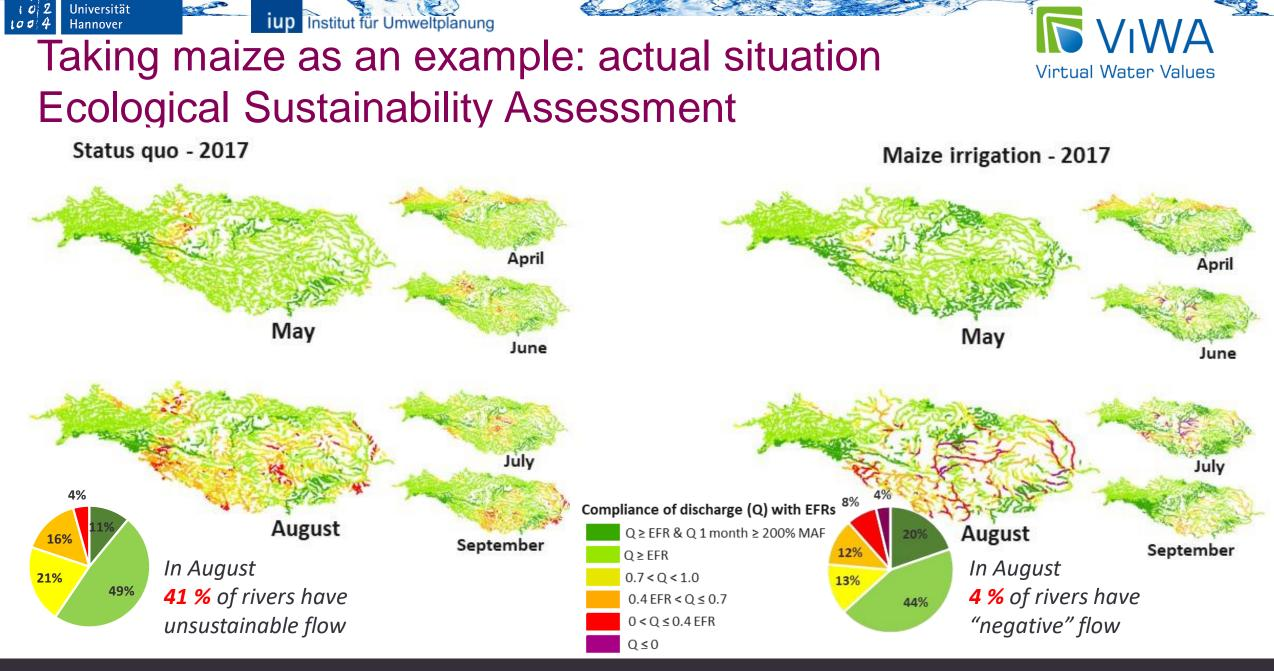


ViWA – Virtual Water Values | GROW Final Conference Berlin | Oct. 21, 2020 | Slide 10 of 16





ViWA – Virtual Water Values | GROW Final Conference Berlin | Oct. 21, 2020 | Slide 12 of 16



Leibniz





Regional Water-Food-Energy-Ecosystems Assessment

Integrated Assessment (2017):

Water: ~ 29 billion m³ extracted per year mostly Hungary and Romanian affected

- Food: maize production increased from ~40 to 78 mio t (roughly doubled), *increase* in volume of sales by ~ 6 billion € (@ 160 €/t maize)
- Energy: reduction of hydropower production from 37.5 to 36.7 PWh/a decrease in volume of sales by app. 30 mio. € (@ 0.04 €/kWh)
- **Ecology:** severe impacts of introducing irrigation of maize on almost all rivers in the Lower Danube, more than 15 % of wetlands are negatively affected

ViWA – Achievements



- Global AWUE Monitor up and running, roll out on foodsecurity-tep
- Spin-off from development of Global AWUE Monitor:
 - Europe Early Yield Forecast System by VISTA GmbH
- The General Comptutable Equilibrium model ART for the first time incorporates agricultural water (blue and green water) in the evaluation of scenarios for moving towards a more sustainable water use in agriculture and industry by taking into account global commodity trade.
- New tools for regional water-food-energy-ecology assessment successfully implemented and tested in the complex Danube basin
 - Regional ICPDR workshops to inform Danube country Ministries
- Water Governance Assessment Scheme to support management of water shortage challenges



LUDWIG-

MAXIMILIANS-

UNIVERSITÄT

MÜNCHEN

Dept. of Geography,

University of Munich

Prof. Dr. Wolfram Mauser

(coordinator)

Dr. Tobias Hank Elisabeth Probst



Planning, University of Hanover

Prof. Dr. Christina von Haaren



Institute for the World Economy, Kiel

Dr. Ruth Delzeit Prof. Dr Gernot Klepper



Helmholtz-Zentrum Geesthacht, Climate Service Center Germany, Hamburg

> Prof. Dr. Daniela Jacob Dr. Susanne Pfeiffer



HELMHOLTZ

UFZ

ZENTRUM FÜR

Helmholtz Center for

Environmental Research (UFZ), Leipzig

Prof. Dr. Sabine Attinger

UMWELTFORSCHUNG

Leibniz Supercomputing Centre (LRZ) of the Bavarian Academy of Sciences, Munich

> Prof. Dr. Dieter Kranzlmüller Dr. Jens Weissmüller



Federal Ministry of Education and Research

3

The collaborative project ViWA is sponsored by the Federal Ministry of Education and Research (BMBF) as part of the funding measure "Water as a Global Resource" (GRoW)




in the framework program FONA (Research for Sustainability)



VISTA Geoscience Remote Sensing GmbH, Munich

Dr. Heike Bach Philipp Klug



þ

Funded